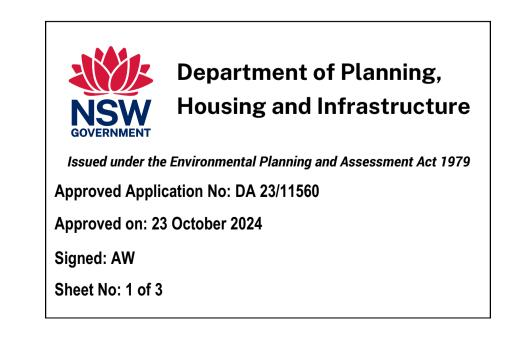
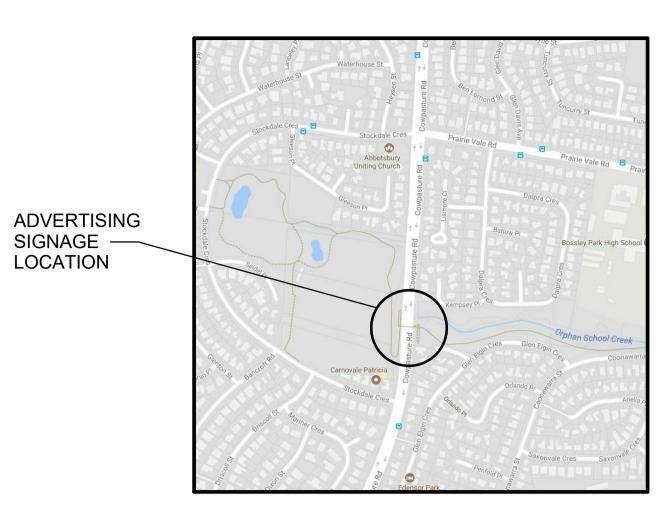


EXISTING ADVERTISING SIGNAGE PLAN

SCALE 1 : 100






LOCALITY PLAN
NOT TO SCALE

<u>NOTES</u>

- 1. SCALES AS SHOWN.
- 2. DIMENSIONS SHOWN ARE IN MILLIMETRES.



TRANSPORT FOR NEW SOUTH WALES

EXISTING ADVERTISING SIGNAGE
COWPASTURE ROAD BOSSLEY
PARK

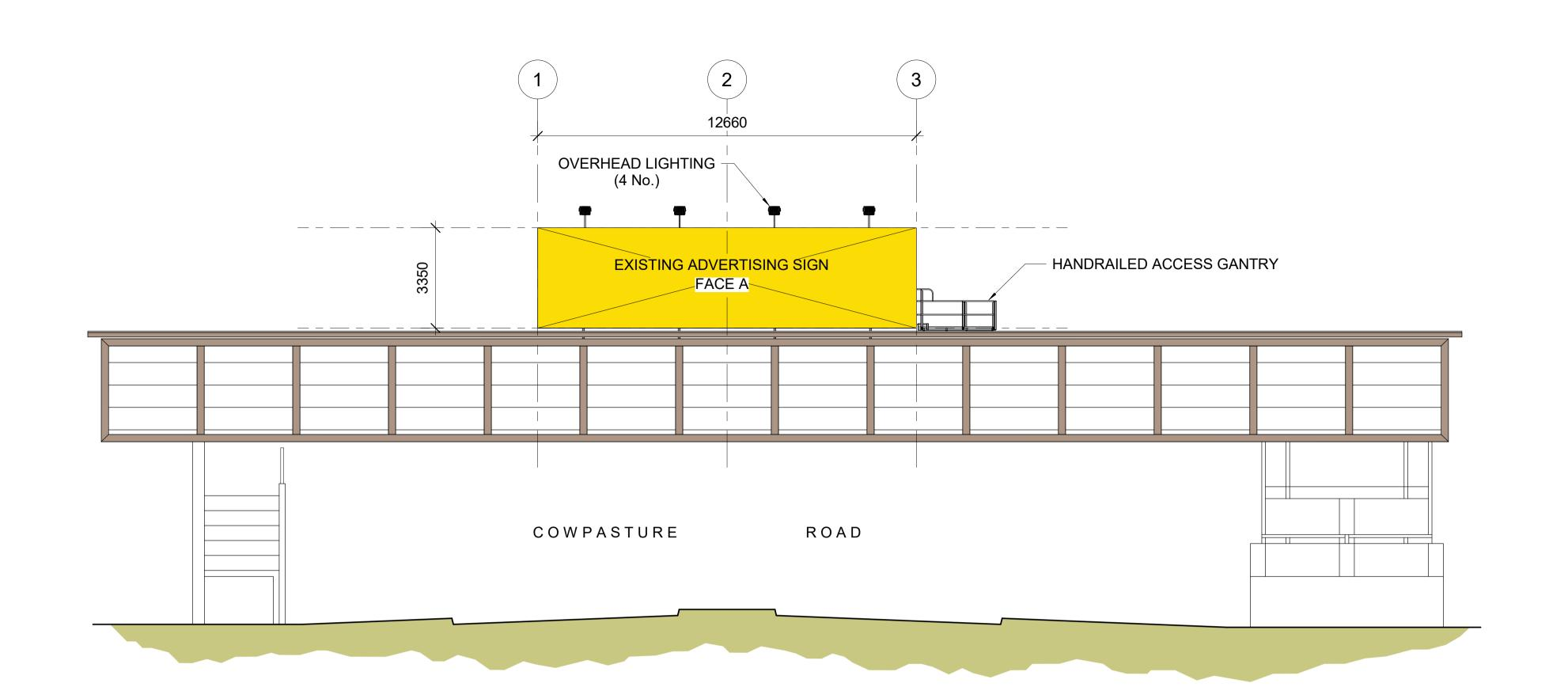
GENERAL ARRANGEMENT - SHEET 1



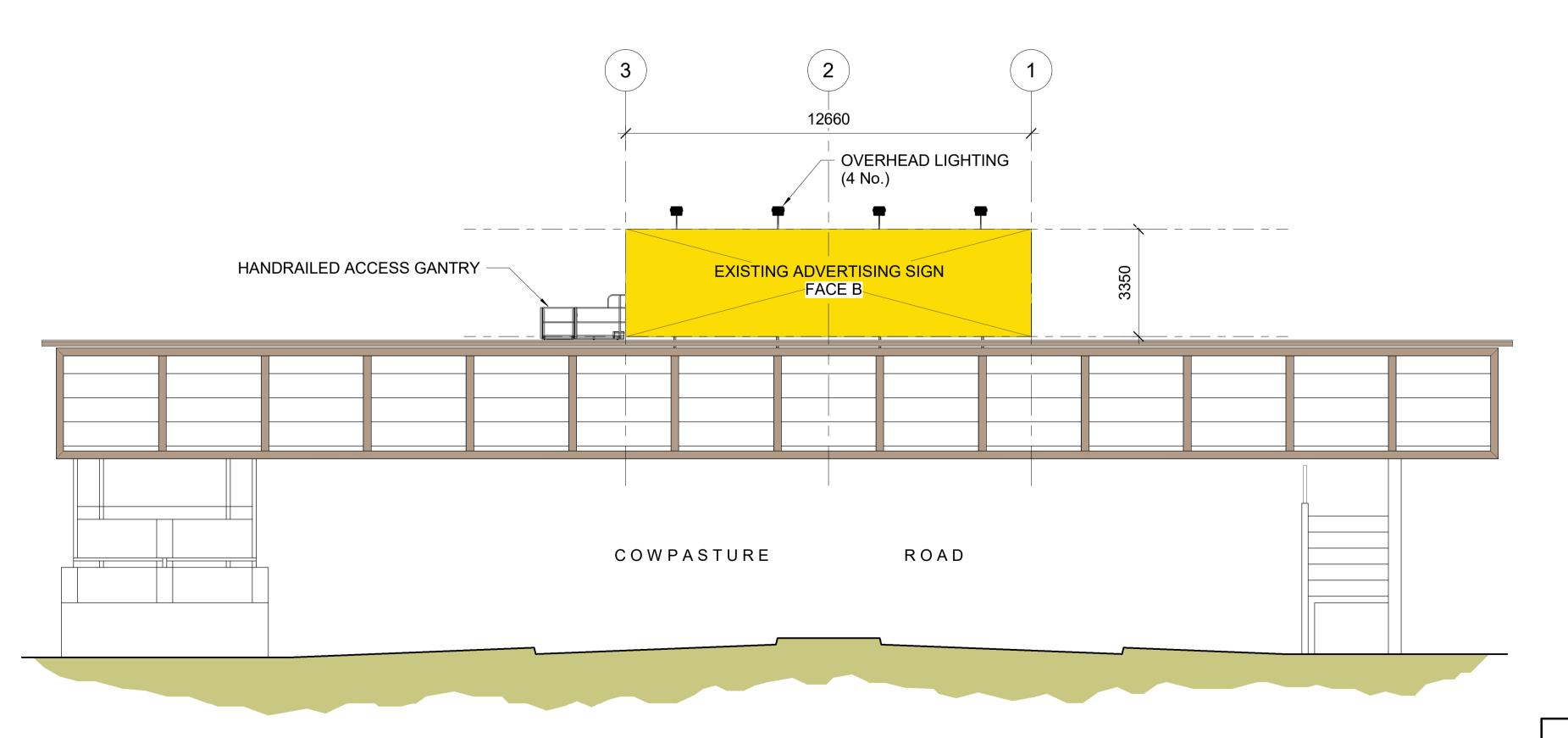




	PREPARE
coh media	DESIGNC.S
o la	DRAWING _ C.S
oOh!Media Level 2, 73 Miller Street Tel:	APPROVED DESI
North Sydney NSW 2060 +61 (0)2 9927 9555	



EXISTING NORTH ELEVATION (SIGN FACE A) SCALE 1: 100



EXISTING SOUTH ELEVATION (SIGN FACE B)

SCALE 1:100

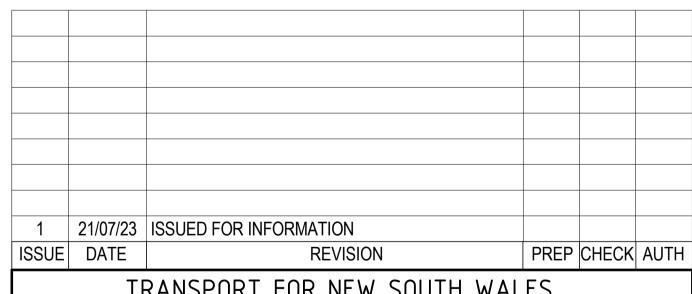
100mm on Original

NOTES

- 1. SCALES AS SHOWN.
- 2. DIMENSIONS SHOWN ARE IN MILLIMETRES.



Sheet No: 2 of 3



TRANSPORT FOR NEW SOUTH WALES

COWPASTURE ROAD FAIRFIELD CITY COUNCIL **EXISTING ADVERTISING SIGNAGE** COWPASTURE ROAD BOSSLEY PARK

GENERAL ARRANGEMENT - SHEET 2





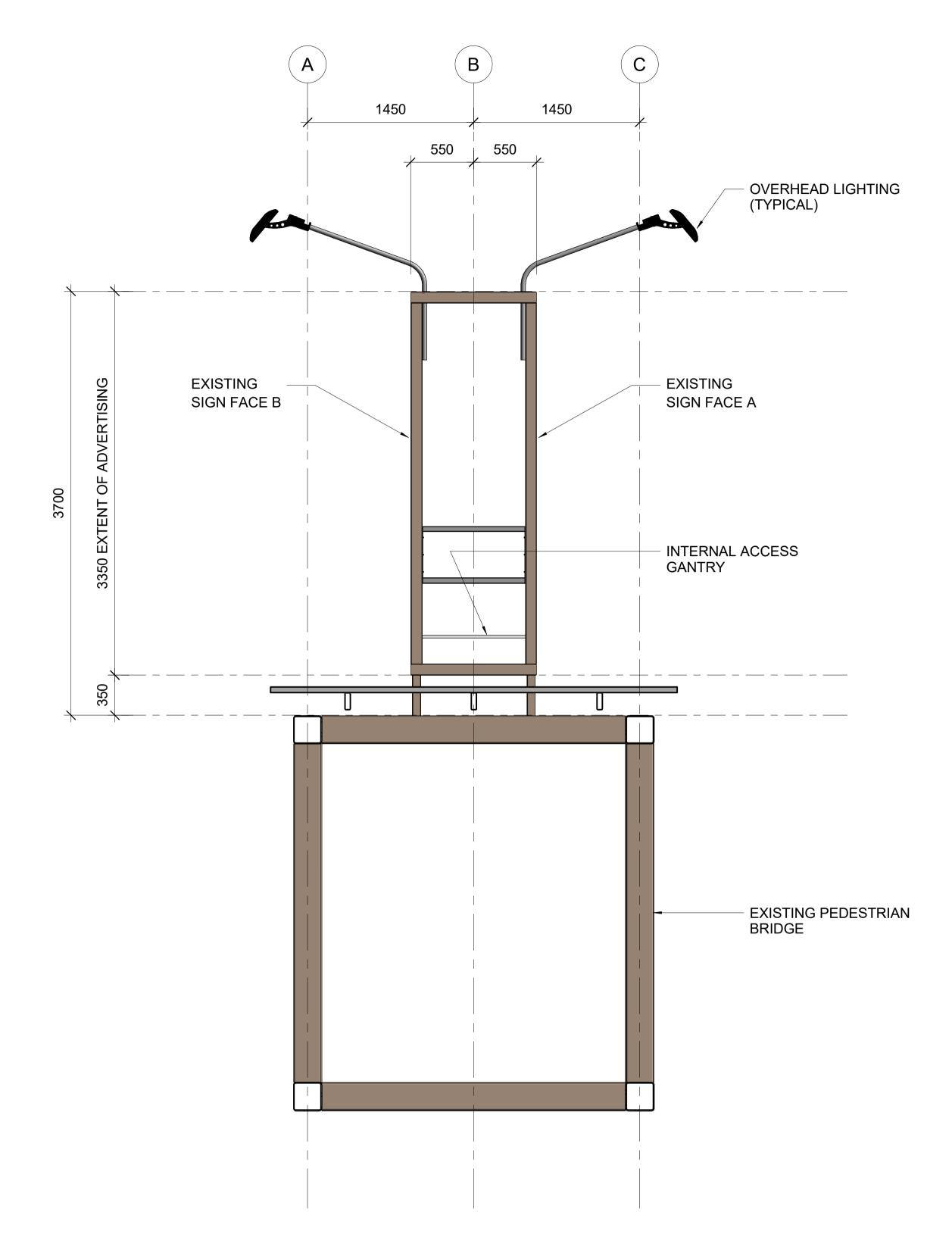
Transport for NSW

	1.	PREI
coh!r	nedia	DESIGN_
	DRAWING	
oOh!Media Level 2, 73 Miller Street	Tel:	APPROVED
North Sydney NSW 2060	+61 (0)2 9927 9555	

- (-)							
PREPARED	REGISTRATION No OF PLANS						
DESIGNDesigner	DS2023/000790						
DRAWING _Author		RTA	BRIDGE	NUMBER	B969)2	
APPROVED DESIGN QA REC	ISSU	IE STATI	JS:	PRELIMINARY			
DIRECTOR	SHE	ET No	DA.02	ISSUE	1		

NOTES

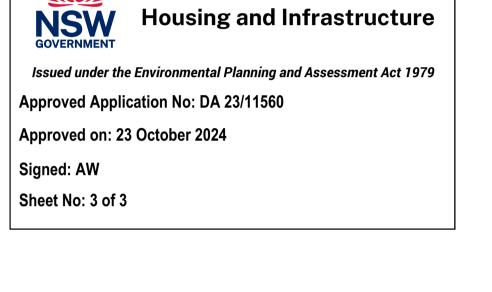
- 1. SCALES AS SHOWN.
- 2. DIMENSIONS SHOWN ARE IN MILLIMETRES.



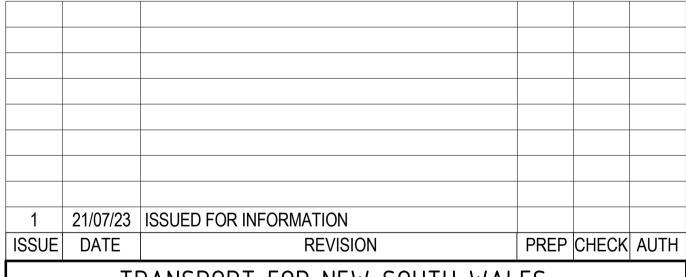
TYPICAL SECTION

SCALE 1 : 25

100mm on Original



Department of Planning,



TRANSPORT FOR NEW SOUTH WALES

COWPASTURE ROAD

EXISTING ADVERTISING SIGNAGE

COWPASTURE ROAD BOSSLEY

PARK

GENERAL ARRANGEMENT - SHEET 3









		PREPARED	CHECKED	REG	ISTRATI	ION No OF PLA	NS	NS		
	DESIGNDesigner DRAWING_Author				DS2023/000790					
					RTA BRIDGE NUMBER			B9692		
		APPROVED DESIGN QA RECORDS				JE STAT	US:	PRELIMINARY		
55						ET No	DA.03	ISSUE	1	